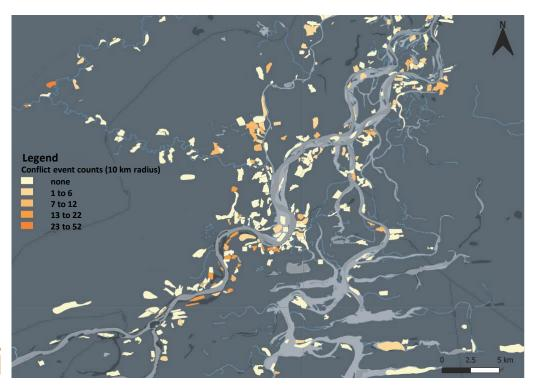




Does irrigation strengthen climate resilience?

A geo-spatial impact evaluation of interventions in Mali



IEG Symposium: Unlocking the Potential of Geospatial Analysis for Evaluation, Wahington DC, April 2024

Dr Mascha Rauschenbach (DEval)

Joint work with: Ariel Ben Yishay, Rachel Sayers, Kunwar Singh, Seth Goodman; Madeleine Walker; Souleymane Traore; Martin Noltze




Background & research questions





Background & research question



03.04.2024 Page 3









Economic resilience



Agricultural production



Food security



Income



Social resilience



Women empowerment



Peace & Conflict

Environmental resilience



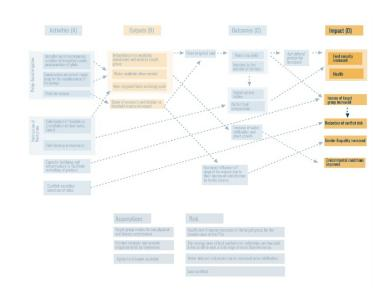
Wind erosion



Soil moisture



Biodiversity



03.04.2024 Page 4



Methodology

Identification

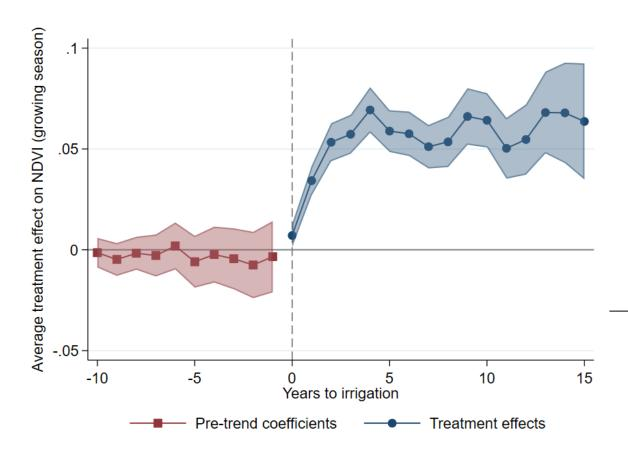


Quasi-experimental roll-out design

$$AgOutcome_{irt} = \alpha + \sum_{y=-10}^{10+} \beta_y YearToTreatment_{irt} + \gamma Precip_{irt} + \lambda Temp_{irt} + D_i + D_{rt} + \epsilon_{irt}$$

- *i* indexes polygons, *r* regions, *t* year
- Identifying assumption: outcomes not otherwise correlated with roll-out timing
 - · Conditional on polygon-specific means, region-year means, and weather
- Confirm robustness to dynamic T effects via Borusyak et al (2021), de Chaisemartin and D'Haultfoeuille (2020)





Borusyak et al (2021) estimator

Data sources



- 1. Project data
- 2. Climate variables
- 3. Landsat
- 4. Survey data
- 5. Conflict event data
- 6. High resolution



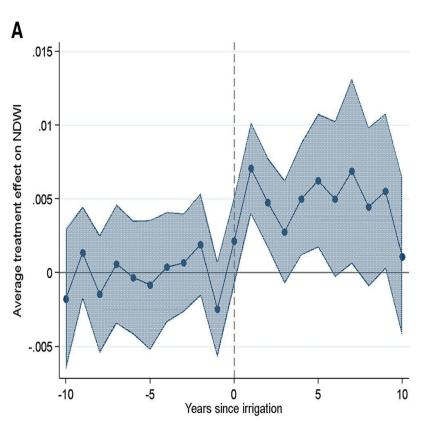


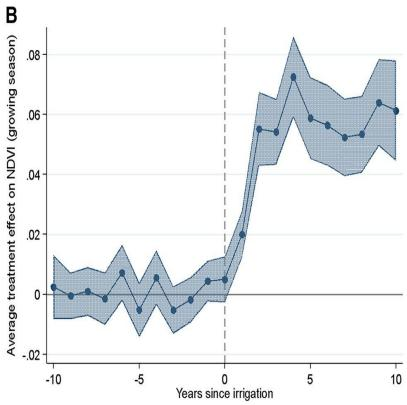
Findings



DEval GERMAN INSTITUTE FOR DEVELOPMENT EVALUATION

Agricultural production

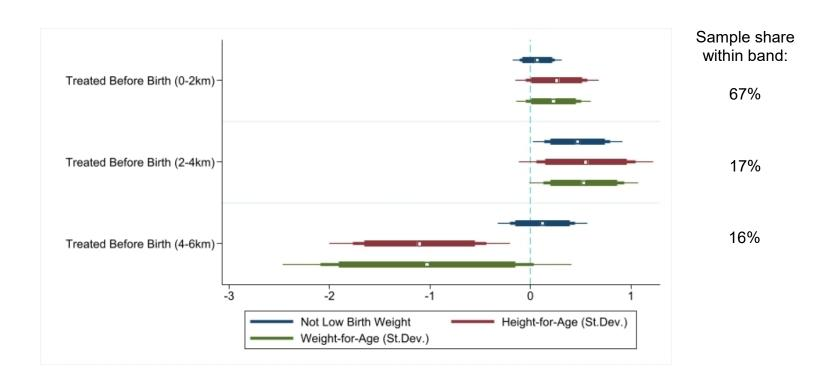






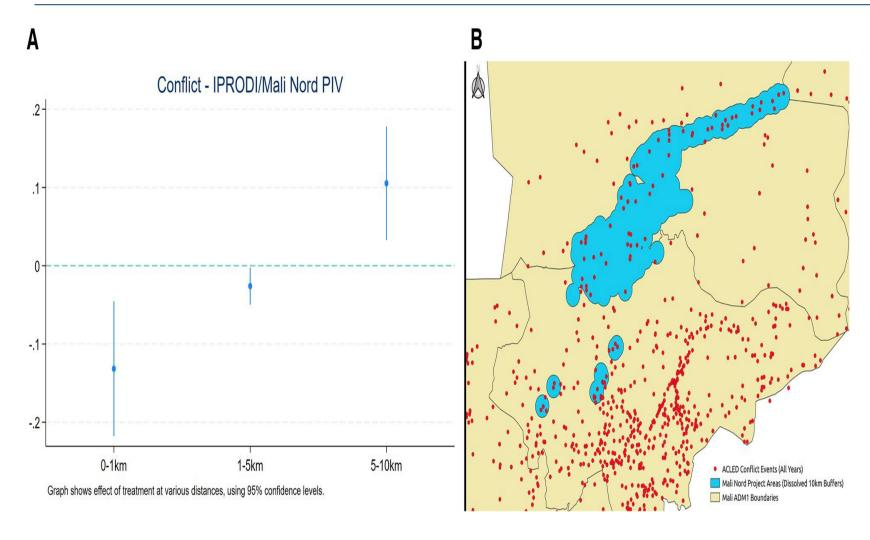


Child Health & Nutrition: Results



Conflict

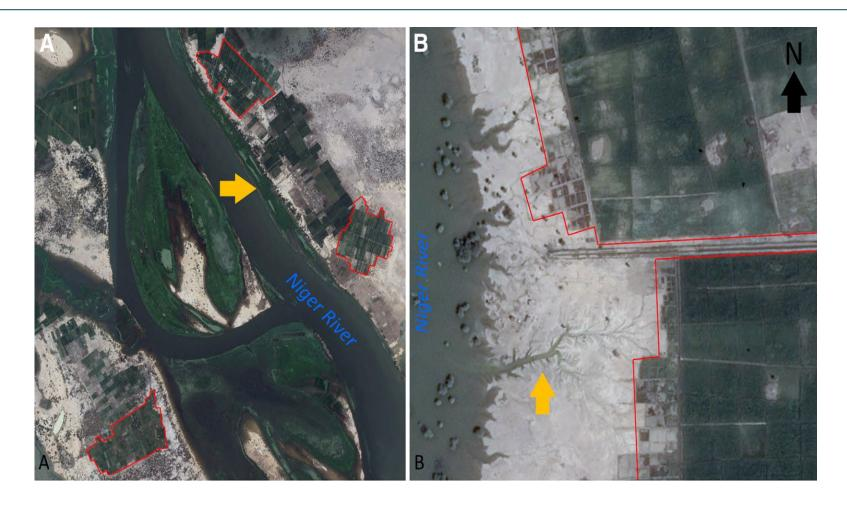








Ecological impacts







Take aways



Pump-based irrigation had long-lasting positive effects on agricultural production & child health



Suitable approach if intervention has a geospatial dimension

Requires high quality data on site locations and boundaries

Suitable if access to the field is limited (pandemic, conflict)

Suitable if baseline data absent

Final sample selection and compiling of polygon data time-intense



Continued monitoring of projects with geodata

Repository of evaluations using geodata

03.04.2024 Page 15